

Leon County Department of Development Support and Environmental Management

Street Naming Notification Information for Leon County And The City of Tallahassee, FL.

January 2022 - March 2022





Leon County Department of Development Support and Environmental Management



DATE: February 28, 2022

TO: Distribution List

FROM: Lisa Scott, Leon County Addressing Program Coordinator

<u>SUBJECT:</u> Street Name Communications for Leon County and the City of Tallahassee Florida from January through March 2022

The Department of Development Support and Environmental Management has approved this information packet for both Leon County and the City of Tallahassee. A location map of each street is included for reference.

Leon County New Street Name Notice

Hansel Hill Public Subdivision – Located in Township and Section, 11-11, 1N 1E *"Hansel Hill Dr"* is pending construction with an address range of 2000 - 2085.

Fallschase Residential Public Subdivision - Located in Township and Section 11-26, 1N 1E. The original plat for this subdivision was approved for modification under the replat prevision process of the Leon County Land Development Code. The original street names approved prior to replating are rescinded and replaced with the following streets:

- 1. Rampart Dr., extension.
- 2. Bienville Pl., extension.
- 3. Coniti Rd.
- 4. Dartez Ct.
- 5. Slidell Cir.
- 6. Chicory Rd.
- 7. Chesnay Cir.
- 8. Beauregard Way
- 9. Kenyon Pl.
- 10. Zandaloo Rd.

- 11. Acadian Blvd., extended.
- 12. Ursaline St.
- 13. Landry Ln.
- 14. Thibodeax Trl.
- 15. Duhon St.
- 16. Tulane Way
- 17. Calcasieu Pass
- 18. Bossier Run
- 19. Catahoula Walk
- 20. Loyola St.
- 21. Benoit Cir.

Special Note: The new streets are pending construction and the address ranges will be forthcoming.

The shops at Bannerman Village (Cawthon Project) – Located in Township and Section, 14-08, 2N 1E - The street name of "*Cawthon Blvd*" in accordance with the amended site plan has been changed as outlined below:

- **"BANNERMAN BLVD"** address range is 8400 8500 and will be tracked as a public to private street once construction is complete. The private portion of this street is designated the loading and unload area for commercial delivery.
- *"BULL HEADLEY RD"* this newly approved section is pending construction with an address range of 8200 8500.

Camellia Oaks Private Condominium Subdivision Phase 3 – Located in Township and Section 11-23, 1N 1E. The private streets are pending construction:

- "Oak Run Cir" new address range is 4300 4390.
- "Suncrest Ave" new address range is 700 730.
- "Camellia Oaks Ave" extend address range is 170 261.
- "Grace Park Trl" extended address range is 4381 4460.
- *"Bluffton Loop"* new address range is 100 223.

Leon County Street Name Clarification Notice

Related to the approval of LSP21016 - Located in Township and Section 21-29, 1N 1W - Update your tracking systems with the suffix change of "*Parklawn Ct*" to "*Parklawn Cir*" with an increasing address range of 700 - 789 effective immediately.



The City of Tallahassee Street Name Change Notifications

For additional information contact the City of Tallahassee Growth Management Department at (850) 891-7100 or by email at <u>Addressing@talgov.com</u>

Clapham Residential Public Subdivision - In Township 14-33, 2N 1E. The following streets within this residential subdivision has been renamed based on the *preliminary plat status*. Effective date of changes is immediate.

"Isaac Milner Ln" is replacing the existing name of *"Clapham Ln"* on the preliminary plat. *"Carl Linnaeus Way"* is replacing the street name of *"Milner Ln"* on the preliminary plat.

Page 3



New Street Name Notification Map for Leon County FL.

Leon County Addressing Unit Department of Development Support and Environmental Management





Renaissance Center 2nd Floor 435 N. Macomb St. Tallahassee, FL 3230, Phone: (850) 606-1300 Fax:(850) 606-1301 Drawn by Leon County Addressing Staff February 2022



Hansell Hill Public Single Family Subdivision In Township and Section 11-11, 1N 1E

Hansell Hill Dr. The address range is: 2000 - 2085 The public street is Pending Construction.

For street sign information contact the Leon County Public Works Sign Shop Division at (850) 606-1400.



TE: This product has been complied from the most accurate source data from taken to the test of indexisses, and are a cont Comp of the only Appraise Could, the C bit of indexisses, and are a cont Comp ourposes only and is not be construct as a legial document or survey instrument. Any reliance on the information contained herein is at the user's own risk. Leon County, the City of Tailhanses, and the Leon County Property Appraiser's Office assume no responsibility for any use of the information contained herein or any isos resulting hereform.



New Street Name Notification Map for Leon County FL.

Leon County Department of Development Support and Environmental Management Addressing Unit

Fallschase Residential Public Subdivision Located in Township and Section 11-26 1N, 1E. Phase's 1-6

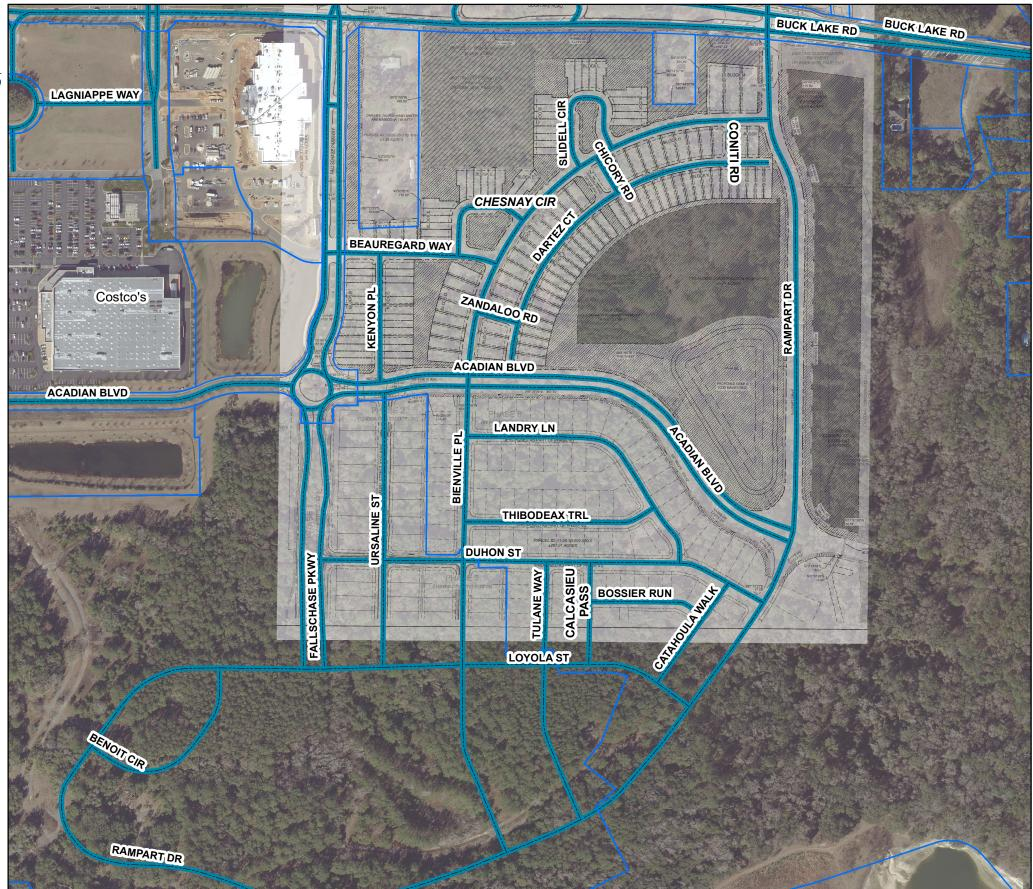
> The original plat for this subdivision was approved for modification under the replat prevision process of the Leon County Land Development Code. The original street names approved prior to replating are rescinded and replaced with the following streets:

> > 1. Rampart Dr., extended. 2. Bienville Pl., extended. 3. Coniti Rd. 4. Dartez Ct. 5. Slidell Cir. 6. Chicory Rd. 7. Chesnay Cir. 8. Beauregard Way 9. Kenyon Pl. 10. Zandaloo Rd. 11. Acadian Blvd. 12. Ursaline St, 13. Landry Ln. 14. Thibodeax Trl. 15. Duhon St. 16. Tulane Way 17. Calcasieu Pass 18. Bossier Run 19. Catahoula Walk 20. Loyola St. 21. Benoit Cir.



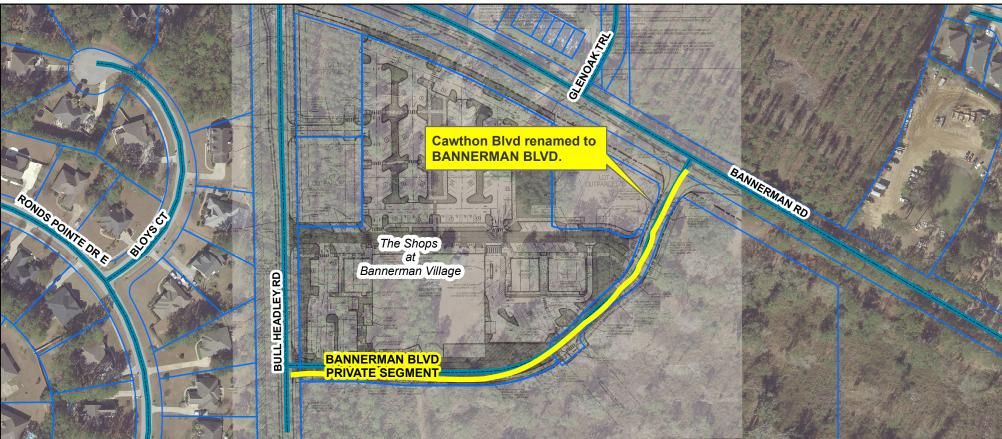
n by Leon County Addressing St August 2020 naissance Center oor 435 N. Macomb St. nassee, FL 3230, e: (850) 606-1300 x:(850) 606-1301 March 2022







New Street Name Notification Map for Leon County FL. Leon County Addressing Unit Department of Development Support and Environmental Management





Drawn by Leon County Addressing S March 2022 Renaissance Center 2nd Floor 435 N. Macomb St. Tallahassee, FL 3230, Phone: (850) 606-1300 Fax:(850) 606-1301



Cawthon Commercial Development Site Plan Amendment Located in Township and Section 14-08 2N, 1E

Cawthon Blvd., has been renamed to Bannerman Blvd. The new address range is 8400 - 8500. Once this roadway is developed it will be tracked as a public to private street. The private portion is designated a loading and unloading area for commercial delivery.

> Bull Headley Rd., address range extension is 8200 - 8500. Extensions pending construction.

Contact the LC/PW Department at (850) 606-1400 for street sign information.





New Street Name Notification Map for Leon County FL.

Leon County Addressing Unit Department of Development Support and Environmental Management

Camellia Oaks a Private Condominium Subdivision Phase 3 Located in Township and Section 11-23, 1N 1E. All streets are private and paved.

1. Oak Run Cir. With a new address range of 4300 - 4390.

2. Suncrest Ave. With a new address range of 700 - 730.

3. Camellia Oaks Ave. With an extended address range of 170 - 261.

4. Grace Park Trl. With an extended address range of 4381 - 4460.

5. Bluffton Loop With a new address range of 100 - 223.

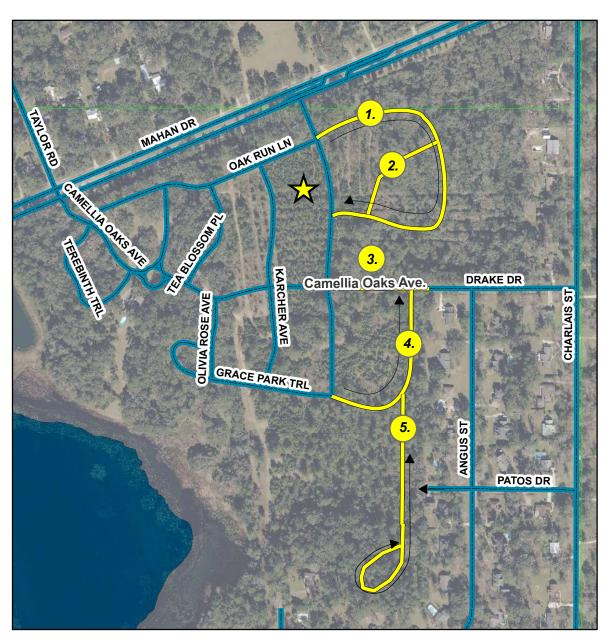


Leon County Department of Development Support and Environmental Management Addressing Unit Renaissance Center - 2nd Floor 435 N. Macomb Street Tallahassee, FL 32301 Phone: (850) 606-1300 Fax:(850) 606-1301

Date Drawn: February 2022



E The modern has no energy of the first sector of the first sector



For street sign information contact the Leon County Public Works, Sign Shop Division at (850) 606-1400.



Street Name Clarification Map for Leon County FL.

Leon County Addressing Unit Department of Development Support and Environmental Management





Renaissance Center 2nd Floor 435 N. Macomb St. Tallahassee, FL 3230, Phone: (850) 606-1300 Fax:(850) 606-1301 Drawn by Leon County Addressing 5 February 2022

Legend PolniAdd Streets Parcois City Limits EASMENT TYPE ABANDONED ACCESS

Parklawn Ct., suffix has been changed and will now be tracked as

Located in Township and Section 21-29, 1N 1W

"Parklawn Cir." This suffix change is related to the approval of project LSP21016 for the conversion of existing garage structures to residential units. The asphalt drive is private with an increase address range of 700 - 789. Please update your tracking system.

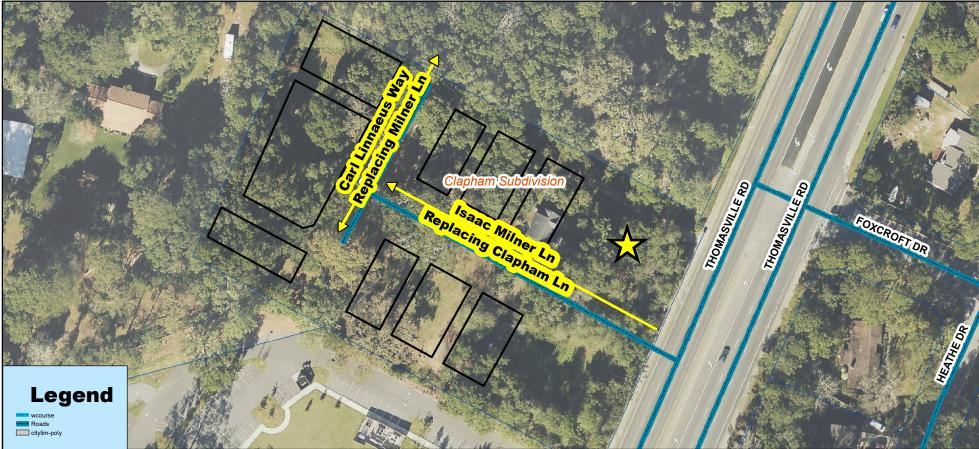
For street sign information contact the Leon County Public Works, Sign Shop Division at (850) 606-1400.



TE: This product has been completed from the most accurate source data from Leon County Property the Clip of Talamases, and the Leon County Property Appraiser's Office. However, this product is for reference purposes only and is not be construited as a legital document or survey instrument. Any reliance on the information contained herein is at the user's som risk. Leon County, the Cly Talamasses, and the Leon County Property Appraiser's Office assume no responsibility for any use of the information contained herein or any loss resulting thereform.



Street Name Change Notification Map for the City of Tallahassee FL. Addressing Unit Leon County Department of Development Support and Environmental Management





Date Drawn: February 2022

Clapham Residential Public Subdivision Modification to Preliminary Plat Located in Township and Section 14-33, 2N 1E.

- 1. "Isaac Milner Ln" is replacing the street name of Clapham Ln.
- 2. "Carl Linnaeus Way" is replacing the street name of Milner Ln. Street Name Changes Effective Immediately.



